Coal Creek & Rock Creek Trails

20th Anniversary Celebration



Boulder County

City of Lafayette

City of Louisville

Town of Superior

Town of Erie

City & County of Broomfield

Urban Drainage & Flood Control District

Great Outdoors
Colorado







A little history... 1921 Railroad Trestle at Commerce Court, Lafayette





...into the future

2010 Railroad Trestle at Commerce Court, Lafayette



First trail segment opens at Dutch Creek Open Space in Louisville





Planning begins for the Coal Creek trail from Empire Drive to S. Public Road





Planning begins for the Coal Creek trail from Empire Drive to S. Public Road










1992 Coal Creek Trail from Empire Drive to S. Public Road constructed













1992 Coal Creek Trail from Empire Drive to South Public Road opens






Coal Creek Trail from Empire Drive to South Public Road opens



Foundation Mission

Provide an organization to secure funding, initiate planning, and to assist in the acquisition, development, and maintenance of the Coal Creek/Rock Creek Trail and to ensure its continued solvency and integration into a regional network of nonmotorized multi-use trails.







RCC



National Trails Day – Discover Nature Event





National Trails Day – Discover Nature Event





Coal Creek Trail from Dillon Road to Augusta Drive, Louisville





Coal Creek Trail from Avalon Avenue to the BNSF RR, Lafayette





Coal Creek Trail from Avalon Avenue to the BNSF RR, Lafayette





RCC



1994 Aquarius Trailhead






1994 Aquarius Trailhead

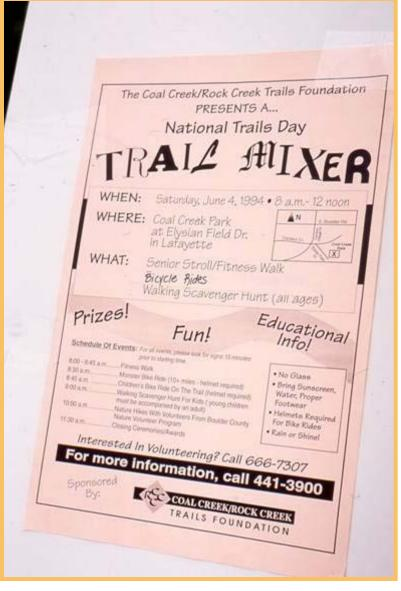




1994 National Trails Day – Trail Mixer







1994 National Trails Day – Trail Mixer






RCC



1994 National Trails Day - Trails Mixer








Coal Creek Trail S. 96th to Aquarius Hill





1995 Coal Creek Trail SH 42 Underpass





1995 Coal Creek Trail SH 42 Underpass












1995 Flood of 1995, North of SH 42





Flood of 1995, RR Bridge by Commerce Court





Flood of 1995






Coal Creek Trail from Dutch Creek Open Space to Augusta Drive, Louisville





1996 BNSF RR Underpass Construction





1996 BNSF RR Underpass Construction






1996 BNSF RR Underpass Construction





1996 BNSF RR Underpass Construction





1996 BNSF RR Underpass Complete













Coal Creek Trail from the RR Underpass to 120th Street.





Coal Creek Trail from S. Public Road to Avalon Avenue opens






Stearns Lake off the Rock Creek Trail in the Carolyn Holmberg Preserve





Rock Creek Trail from Exempla Circle to 120th Street opens









Coal Creek Trail from Superior Town Hall to Dillon Road opens.






Coal Creek Trail, US 36 Underpass opens






Coal Creek Trail Underpass of S. Public Road opens





2003 Flagg Park Trailhead bridge constructed.





2003 Rock Creek Trail through, McCaslin Blvd to Flatirons Crossing





Coal Creek, Singletree Trail opens from Coal Creek Drive to 3rd Avenue, Superior






Singletree Trail opens from Coal Creek Drive to 3rd Avenue, Superior






Rock Creek Trail - Imel Trail from Northwest Parkway to Exempla Circle opens





Coal Creek Trail S. 96th Street Underpass











2007 Empire Crossing is regraded





2007 Empire Crossing is regraded





Rock Creek trail from S. 96th to W. Midway Blvd





Rock Creek Trail, US 287 to Dillon Road construction.






2009 Rock Creek Trail opening ceremony





Rock Creek Trail, US 287 to Dillon Road is completed.





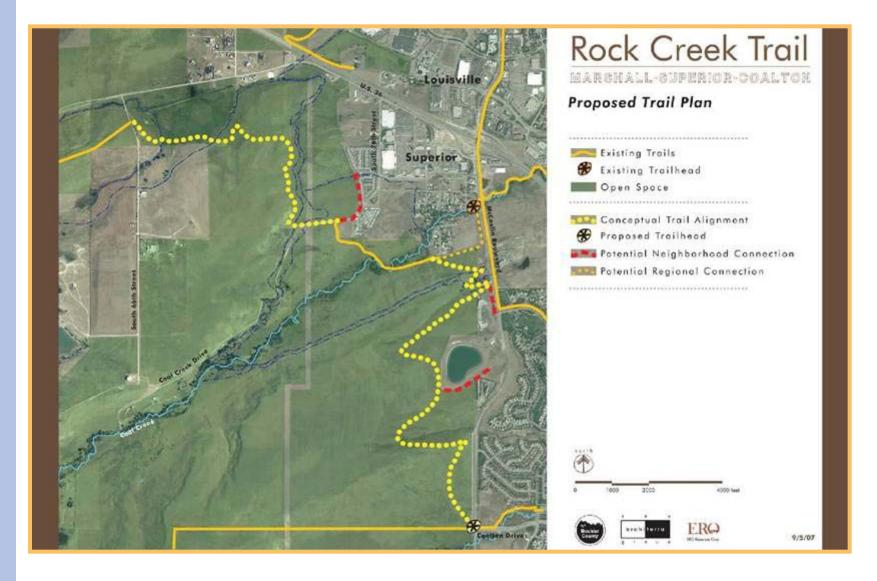
Rock Creek Trail, US 287 to Dillon Road is completed.





Coal Creek Trail, Marshall Mesa to Coal Creek Drive constructed.





2010 Ro

Rock Creek Trail, 3rd Avenue to Coalton Trailhead, Superior





Rock Creek Trail from 120th Street to confluence of Rock & Coal Creeks





Rock Creek Trail from US 36 to S. 96th Street and W. Midway Blvd. to S. Brainard Dr.





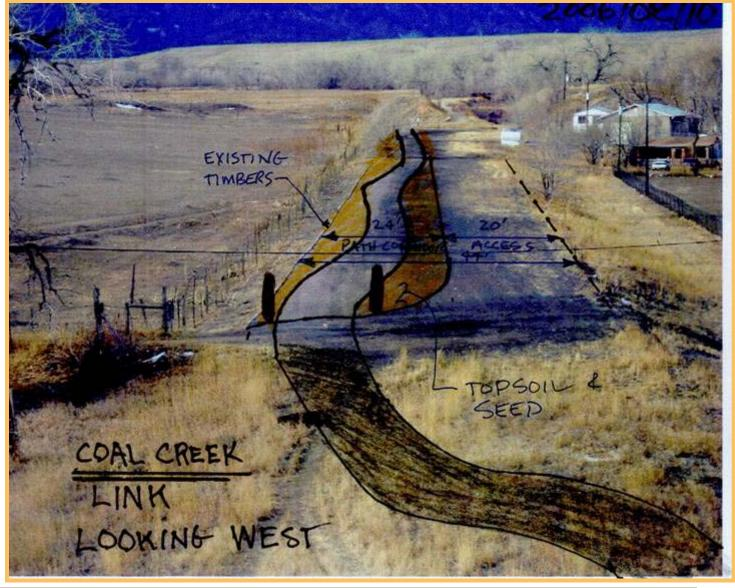
Coal Creek Trail from confluence of Rock & Coal Creeks to Vista Parkway





Coal Creek Trail from 120th Street to confluence of Rock & Coal Creeks





Coal Creek Trail from 3rd Avenue, Superior to the McCaslin Underpass






































- City & County of Broomfield
- Coal Creek / Rock Creek
 Trail Foundation
- City of Louisville

Great Outdoors
 Colorado

County of Boulder

- Urban Drainage & Flood Control District
- Town of Superior
- Town of Erie

City of Lafayette

Staff

Photo Credits: Gary Childress, John Keefe, Joann Dufty, Kristine Nelson, Lafayette, Superior

THANK YOU!!

